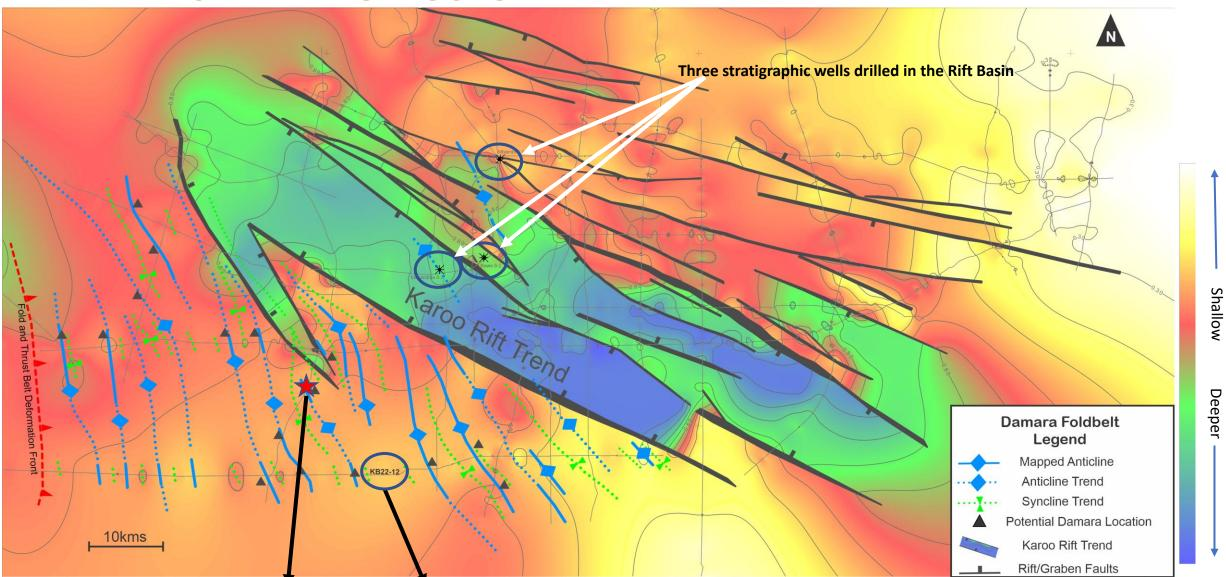
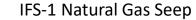
## DAMARA FOLD BELT STRUCTURE MAP

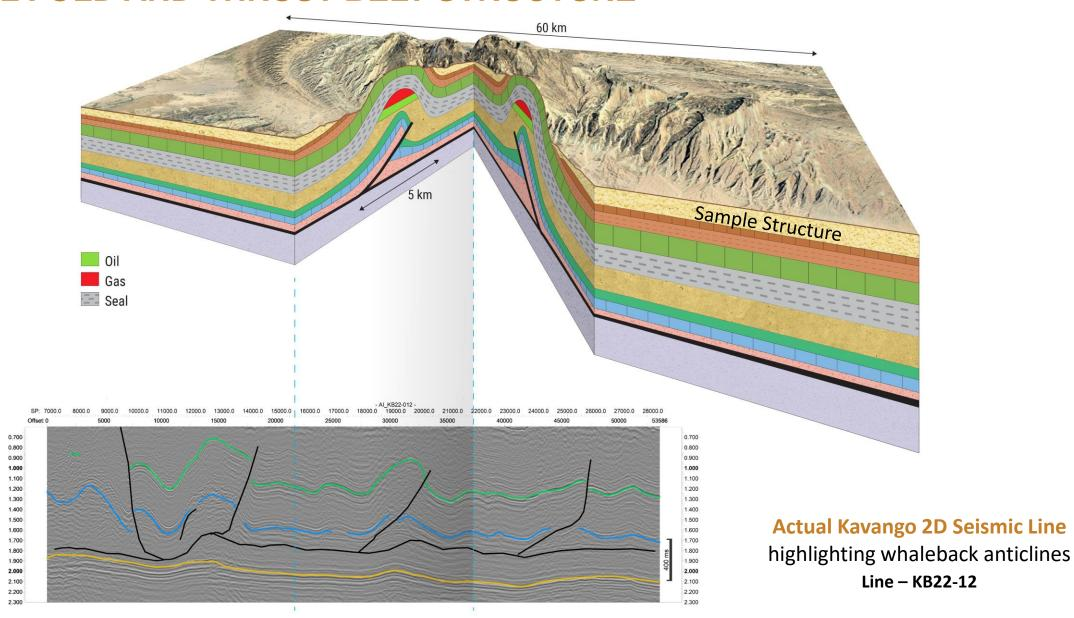




Seismic Line KB22-12 is shown in next slide



## TYPICAL FOLD AND THRUST BELT STRUCTURE





## THE DAMARA FOLD BELT

