



HIGH IMPACT MULTI-WELL DRILLING PROGRAM ONSHORE NAMIBIA

September 2024



Forward Looking Information

Certain information in this Presentation may constitute "forward-looking statements" or "forward-looking information" within the meaning of applicable securities legislation in Canada, the United States and any other applicable jurisdiction (collectively, "forward-looking statements"). Forward-looking statements are provided as of the date of this Presentation and Reconnaissance Energy Africa Ltd. (the "Company") does not intend, and does not assume any obligation, to update these forward-looking statements, except as required by applicable securities law.

Forward-looking statements are often, but not always, identified by the use of words such as "anticipate", "believe", "could", "estimate", "expect", "forecast", "guidance", "intend", "may", "plan", "predict", "project", "should", "target", "will", or similar words suggesting future outcomes or language suggesting an outlook. These statements represent management's expectations or beliefs concerning, among other things, future operating results and various components thereof or the economic performance of the Company and future production and grades. The projections, estimates and beliefs contained in such forward-looking statements necessarily involve known and unknown risks and uncertainties that may cause actual performance and financial results in future periods to differ materially from any projections of future performance or results expressed or implied by such forward-looking statements. Operating conditions can have a significant effect on the timing of events. Accordingly, investors are cautioned that events or circumstances could cause results to differ materially from those predicted. Management of the Company believes the expectations reflected in those forward-looking statements are reasonable, but no assurance can be given that these expectations will prove to be correct and such forward-looking statements included in this Presentation should not be unduly relied upon.

In particular, this Presentation contains forward-looking statements pertaining to, among others, the estimates of prospective resources, the development of a multi-well exploration drilling campaign, the pending joint venture agreement, reduced drilling costs by up to 50% by owning the drilling rig as well as providing control over ongoing drilling program, a proved active petroleum system in the Kavango Rift Basin, and the ability to monetize commercial accumulations of oil and or natural gas.

Forward-looking statements are based on the Company's current beliefs as well as assumptions made by, and information currently available to, the Company concerning future oil and natural gas production levels, the ability to obtain financing on acceptable terms, the ability to renew licenses on favourable terms, and the ability to complete future well drilling in accordance with expected timelines.

Actual results could differ materially from those anticipated in these forward-looking statements as a result of the risk factors set forth below and discussed more extensively in the Company's public disclosure, including the annual information form of the Company dated July 29, 2024 for the financial year ended March 31, 2024, risks related to the nature of the business of the Company; risks related to permits, licences, approvals and authorizations including maintaining and renewing current licenses on favourable terms; risks related to operating in African countries; and joint venture risks.

The above summary of major risks and assumptions related to forward-looking statements included in this Presentation has been provided for readers to gain a more complete perspective on the Company's future operations. However, readers should be cautioned that the above list of factors is not exhaustive, and that this information may not be appropriate for other purposes. Forward-looking statements included in this Presentation are valid only as at the date of this Presentation and the Company does not intend to update or revise these forward-looking statements except as required by applicable securities laws. The forward-looking statements contained in this Presentation are expressly qualified by this cautionary statement.



With respect to the Company's Namibian assets, as the Damara Fold Belt is a prospective resource and the first potential production in the Kavango Basin, an evaluation of commercialization will await a successful discovery well to provide critical production test data, including rates and pressures. Based on reservoir studies, including samples, core, well log analysis, and internal Company estimates, the production is expected to be a combination of oil, natural gas liquids and natural gas, and the reservoir is expected to be a conventional reservoir system, not requiring any special technology for production.

With respect to the Company's Namibian assets, as the Rift Basin is a prospective resource and the first potential production in the Kavango Basin, an evaluation of commercialization will await a successful discovery well to provide critical production test data, including rates and pressures. Based on reservoir studies, including samples, core, well log analysis, and internal Company estimates, the production is expected to be oil with some potential gas and gas liquids, and the reservoir is expected to be a conventional reservoir system, not requiring any special technology for production.

Regarding infrastructure, this area of northeast Namibia has good overall infrastructure, including transportation, communications and services. There is no oil or gas production infrastructure at this time. There is a very strong market for local power generation for Namibia and for all of southern Africa. Conceptually, Gas-To-Power technologies are expected to be the initial commercialization approach, and the main transmission grid for the region crosses PEL 73. It is premature at this time to estimate total cost and time to achieve commercial production.

The Prospective Resource Report prepared by Netherland, Sewell & Associates, Inc. ("NSAI"), entitled "Estimates of Prospective Resource to the Reconnaissance Energy Africa Ltd. Interest in Certain Prospects and Leads located in PEL 73, Kavango Basin, Namibia as of March 31,2024" (the "NSAI Report"). Values represent sum of prospective oil and or natural gas resources for prospects on a 100% working interest basis. Subject to approvals of the pending joint venture farm out agreement between Reconnaissance Energy Africa Ltd. ("ReconAfrica") and BW Energy Limited ("BW Energy"), the working interest ownership in PEL 73 would be ReconAfrica 70%, BW Energy 20% and NAMCOR 10%.



RECON 2.0 | Corporate Snapshot | What's New – Everything



Experienced Management Team with Established Track Record

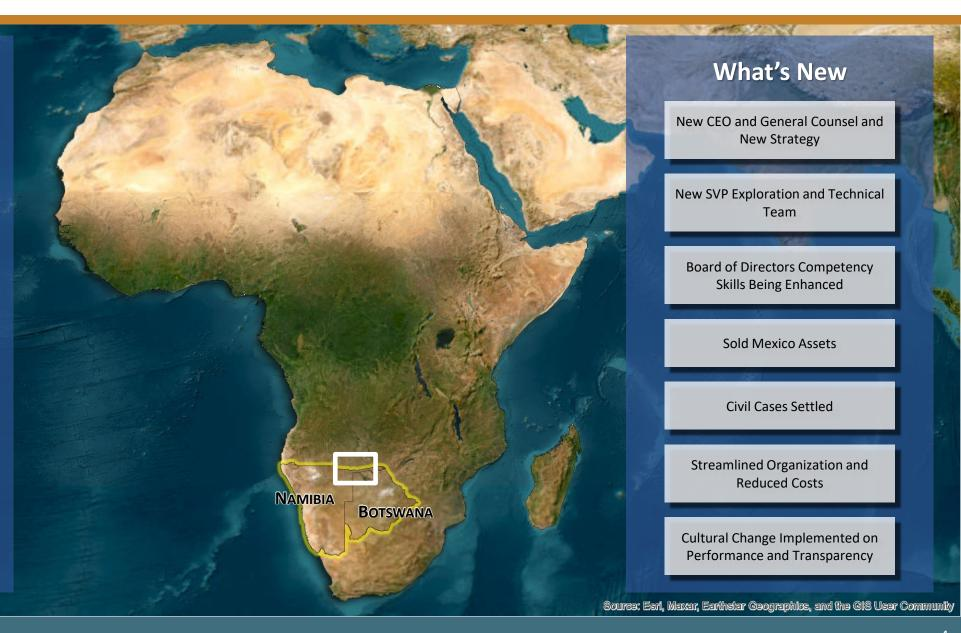
~8.1 Million Acre Concessions Secured with Running Room on Success

Multi-Well Drilling Portfolio First Exploration Well Drilling

De-risked Working Petroleum System with Oil Shows and Gas Seeps

Improving Equity Liquidity
Following Successful Financing

Multi-Well Drilling Program Started July 2024





Executive Leadership and Technical Advisory Team Extensive Exploration Experience

Executive Leadership Team



BRIAN REINSBOROUGH Chief Executive Officer

Deepwater Industry thought leader, with over 35 years of experience including 20 vears in deepwater Gulf of Mexico with a successful track record of building DW companies; made over 18 discoveries in his career including 2 significant discoveries.

Chairman and CEO Venari Resources: President and CEO of Nexen USA.

Discovered over 2.5 bn of oil in his career and raised over \$2.5 bn of equity over course of career.



CHRIS SEMBRITZKY SVP Exploration

Chris is an experienced geologist with a track record of international exploration, appraisal and development programs with significant business development experience.

Over a 20-year career at Anadarko he worked in over forty countries.

Prior to his retirement from Anadarko, Chris was the Vice President of International Exploration, Business Development and New Ventures.





ADAM RUBIN **General Counsel**

Senior General Counsel providing strategic insight and advice to CEOs and Board Chairs.

Expert on financings. M&A, divestitures, governance, ethics, regulatory and stakeholder relations.

Provides a strong entrepreneurial /business judgement orientation at the highest-level business decisions.



HON. DIANA MCQUEEN Chair, SVP Stakeholder Relations

Ms. McQueen has energy and environmental public policy experience from regional, provincial and international levels. She currently serves as a director of MEG Energy.

She has held various Alberta provincial cabinet roles during 2008 to 2015, including Minister of Energy, Minister of **Environment** and Water, and Minister of Municipal Affairs.





NICK STEINSBERGER SVP Operations

35 years of Petroleum Engineering experience in Drilling and Completions.

Innovative and a strong team leader.

Responsible for the stimulation process used in all Shale plays today, developed during his work with Mitchell Energy in the Barnett Shale.

Drilled and completed over 1.200 vertical and horizontal wells throughout North America and worked in most shale basins active today.



CARLOS ESCRIBANO Chief Financial Officer

Mr. Escribano joined the Company in January 2020 and has over 15 years of experience serving the resource industry as CFO for several publicly traded multi-national corporations.

A graduate of the University of British Columbia and Chartered Professional Accountant, he has a depth of experience in financial reporting, strategic planning, tax, treasury, risk management, governance and information technology.

Technical Advisory Team







Senior Geoscience Advisor

JIM OHLMS Senior Commercial Advisor

Highly experienced

professional with

strong Petroleum

foundation and over

Engineering

30 years of

experience

Proven value

engineering,

acquisitions,

international

commercial

exploration.

as Managing

Director -

development and

Most recently served

Ghana/Commercial Manager, West

Africa for Anadarko and Occidental.

mergers &

delivery through

Geoscientist with over

RODNEY KIRKLAND

Successful in both exploration and development roles in numerous basins within the U.S. and globally.

Most recent work focused on Eastern and Southern Africa. including Mozambique (Rovuma basin discoveries), South Africa and Madagascar.

25 years' experience in petroleum systems, prospect generation, and drilling operations.



Differentiating Investment Case

HIGH IMPACT PORTFOLIO

- Deepwater resource potential with onshore cost structure
- Significant running room captured in Damara fold belt play
- Play opening wells in the Damara fold belt play

MULTIPLE MONETIZATION OPTIONS

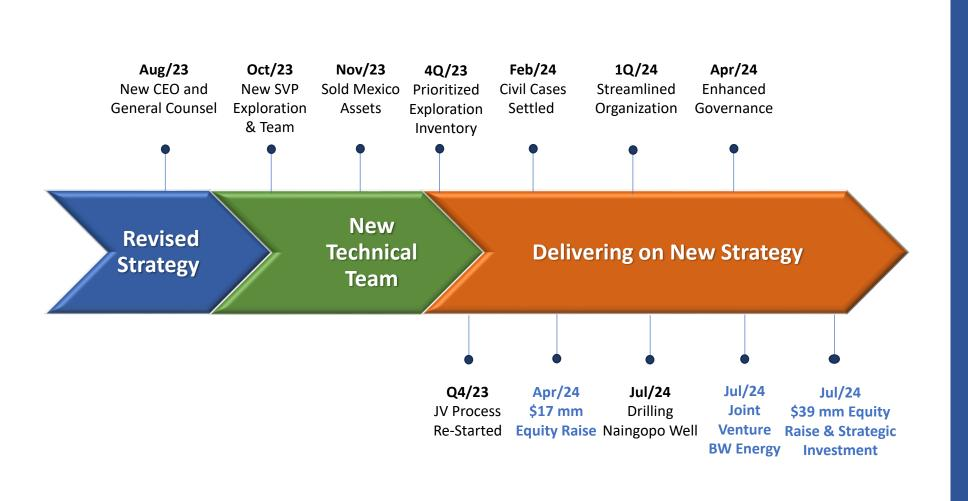
- Deploy Early Productions System in oil success case utilizing nearby infrastructure
- Gas monetization options are ideally located to source low carbon intensity clean sources of gas to local, regional and global markets

CYCLE TIME AND COST STRUCTURE ADVANTAGE

- Deepwater resource potential with the cost structure at fraction of the cost
- Early Productions System allows oil to come to market in 3 years from exploration discovery
- Low F&D costs, cycle time and significant upside yield great returns



Delivering on New Strategy | Recon 2.0



New management team has completely transformed company

Namibia onshore 6.1mm acres – two major plays

Multi-well program to mitigate risk

Cost advantage of onshore

Early Production System

Near term catalysts



Namibia | Onshore Investment Proposition

High Quality Stable Business Environment

✓ Business Friendly Environment

- Multi-party parliamentary stable democracy
- Pro-business government party
- Highly developed banking system

✓ Commercial Framework

- Attractive fiscal terms
- Government carry of 10% until commercialization

✓ Legal

- International arbitration UN
- Corruption Perceptions Index Rank 59 Globally
- Transparent legal and fiscal system
- √ Favorable Infrastructure nearby
- ✓ Strong Government support for energy development



Namibia - The Next Guyana?

- ✓ Over the last 24 months Discovered
 - Over 11 Billion Bbls and 8.7 TCF Gas⁽¹⁾

Majors

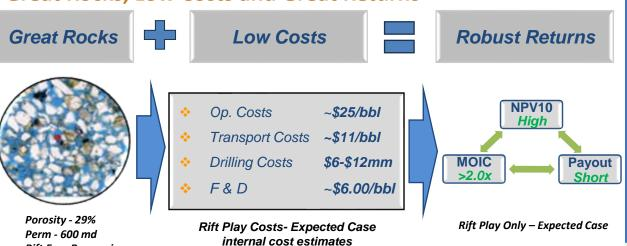
Shell, Total, Chevron, Azule (BP/ENI),
 Woodside, Qatar Energy

✓ Investments

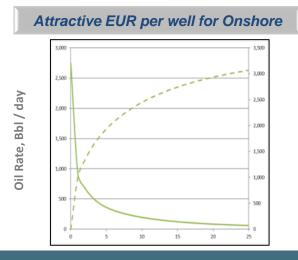
Over \$10 Billion

(1) Source: <u>Upstream Online</u>

Great Rocks, Low Costs and Great Returns



Multi Play, Multi Well, Portfolio with Running Room







Rift Ecca Reservoir

Strategic Joint Venture | BW Energy Joins ReconAfrica and NAMCOR







WORKING INTEREST

- Farming in for a 20% Working Interest (PEL 73 Working Interest; ReconAfrica 70%, BW Energy 20%, NAMCOR 10%)
- Pro-rata share of spending on a multi-well exploration program (first two wells in the Damara Fold Belt) and seismic or additional drilling
- > Transaction subject to customary regulatory approvals

CAPITAL AVAILABLE

- **US\$16 million** Equity investment supporting firm commitment to the exploration program
- US\$22 million Warrant proceeds potentially available on exploration success
- > US\$45 million Declaration of commerciality (FID) additional capital carry based on achieving certain milestones
- US\$80 million Production bonuses based on certain cash flow milestones achieved by BW Energy
- > US\$163 million Total potential consideration, including all incentives and production bonuses after significant free cash flow

IDEAL PARTNER / COMPLEMENTRY SKILL SETS

- Offshore Namibia Holder of Petroleum Production Licence 003 (PPL 003), holds the Kudu Gas Discovery
- Exploration & Development Success Offshore Gabon (Dussafu License, Hibiscus Field), Proven Greenfield Exploration and Development Operator
- Success with both Oil and Gas Exploration and Development
- Significant in-country expertise on local oil and gas markets

A Partnership For the Long-Term Exploration and Development Potential of PEL 73 Onshore Namibia



Capital Structure And Trading History

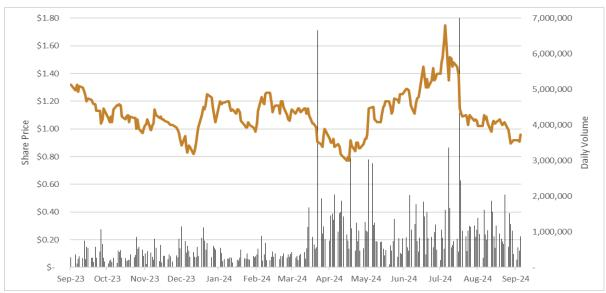
CAPITALIZATION

(All figures in C\$ millions or millions of shares, except per share values)

TSXV:RECO
\$0.92
265.1
25.9
0.3
58.8
350.5
\$243.9

¹⁾ As of August 31, 2024

1Y TRADING HISTORY – IMPROVING VOLUME



Equity Research Coverage

- Research Capital Corp. Bill Newman
 Fox Davies Capital Lionel Therond
 Haywood Securities Christopher Jones

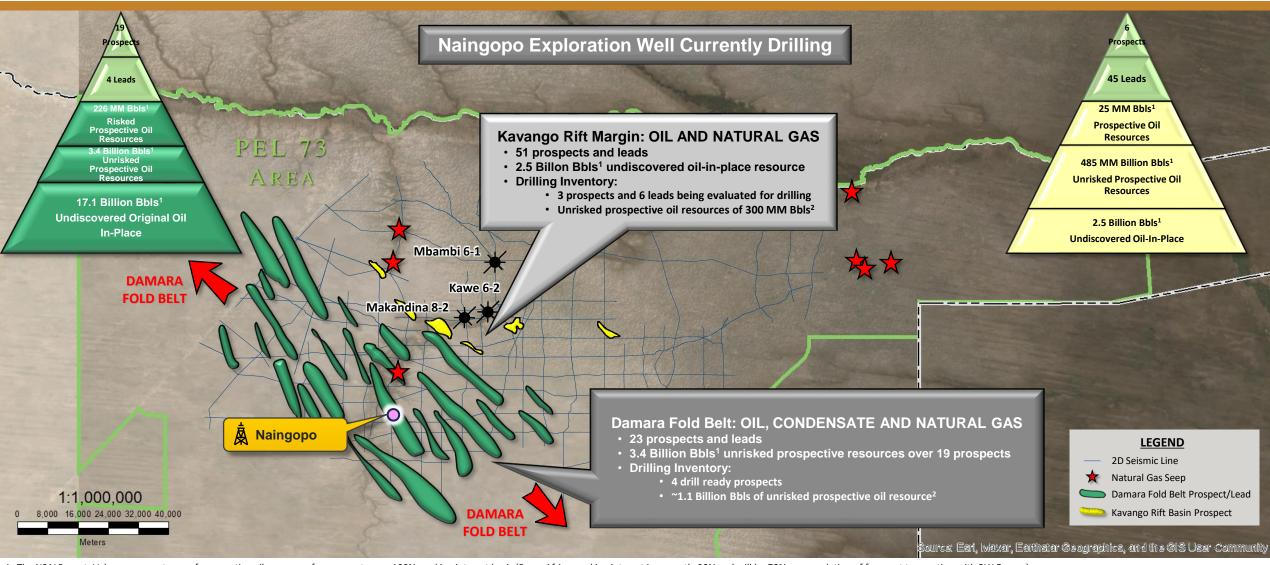
LONG TERM TRADING HISTORY: DRILLING RESULTS DRIVE PRICE





²⁾ Data from Management's Discussion and Analysis (MD&A) as at March 31, 2024, dated July 29, 2024, pro-forma equity financing July 31, 2024

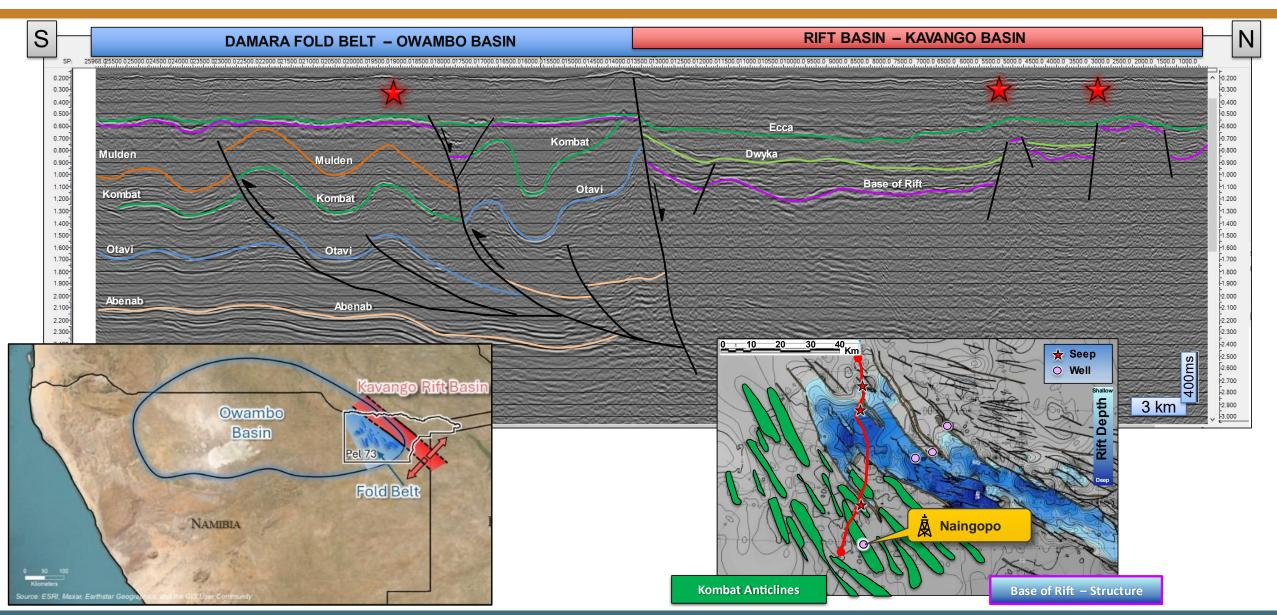
Inventory | Damara Fold Belt and Rift Margin



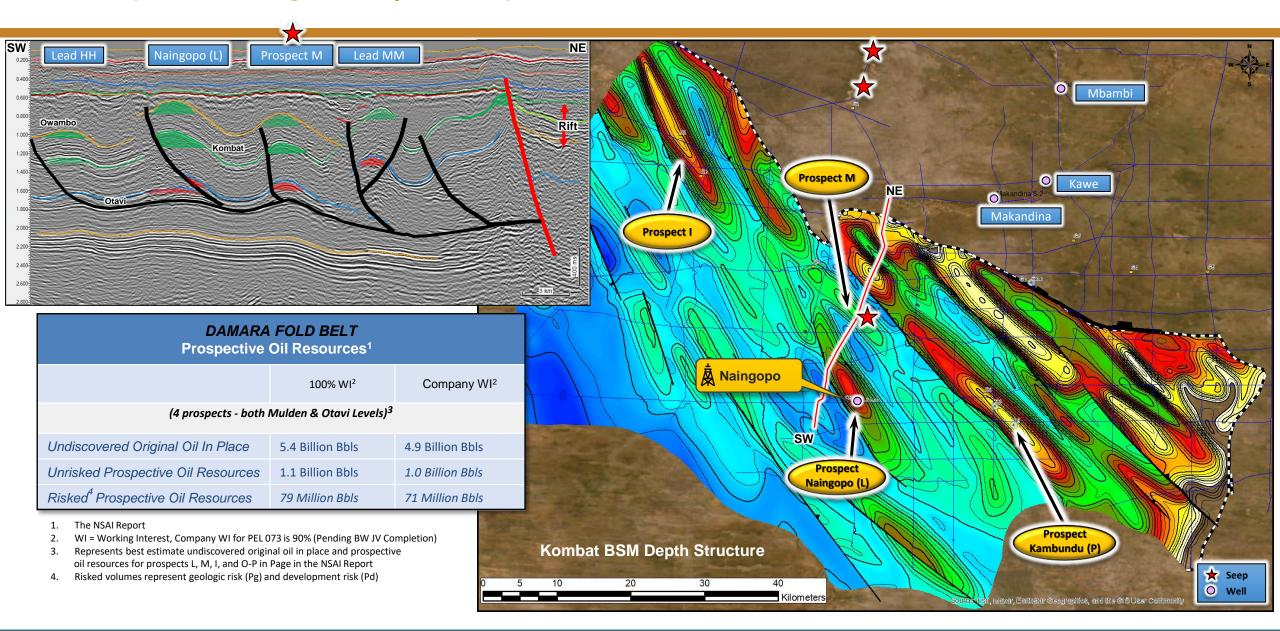
- 1. The NSAI Report. Values represent sum of prospective oil resources for prospects on a 100% working interest basis (ReconAfrica working interest is currently 90% and will be 70% on completion of farm out transaction with BW Energy)
- 2. Drilling inventory locations includes prospects (noted as locations 6,7,63,68 and L,M, I, and O-P) in the Damara Fold Belt and prospects (17, 30, 47) and leads (2,3,4,24A,24B,50) in the Kavango Rift Basin



Regional Overview | Owambo and Kavango Basins

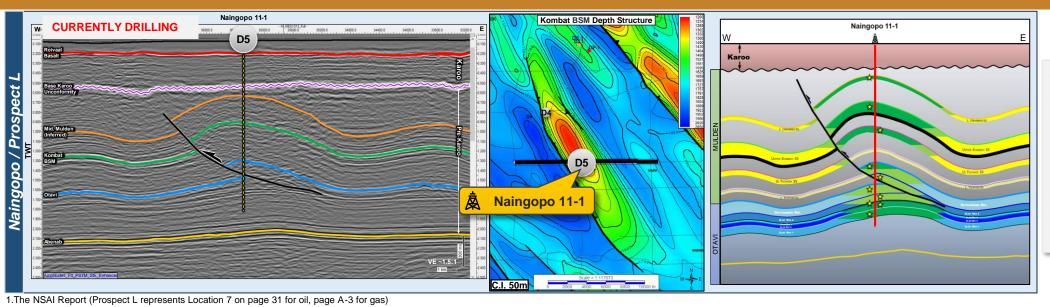


Prospect Running Room | 23 Prospects and Leads





Multi-Well Drilling Portfolio | Damara Fold Belt

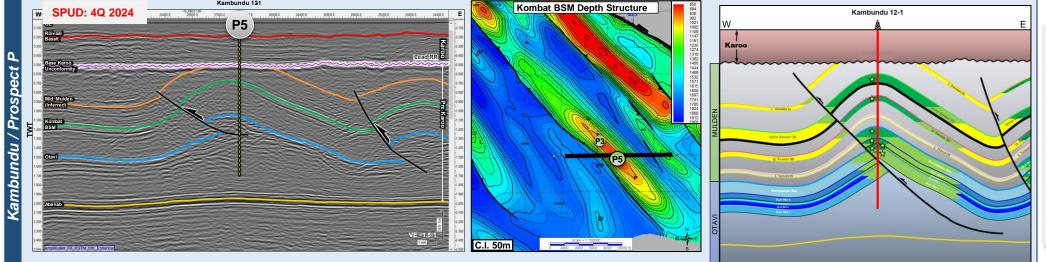


Naingopo (L) Attributes:

- Large 4-way dip closures at Mulden
- Stacked reservoirs
- Closures ~4,900 acres

Drilling Depth: 3,800m MD Chance of Oil: Moderate-High¹ Unrisked Prospective Oil or Gas Resource Potential:

- 181 MM Bbls1
- 937 Bcf ¹



Kambundu (P) Attributes:

- Large 4-way dip closures at Mulden
- Stacked reservoirs; shallow maturation
- Closures ~4,500 acres

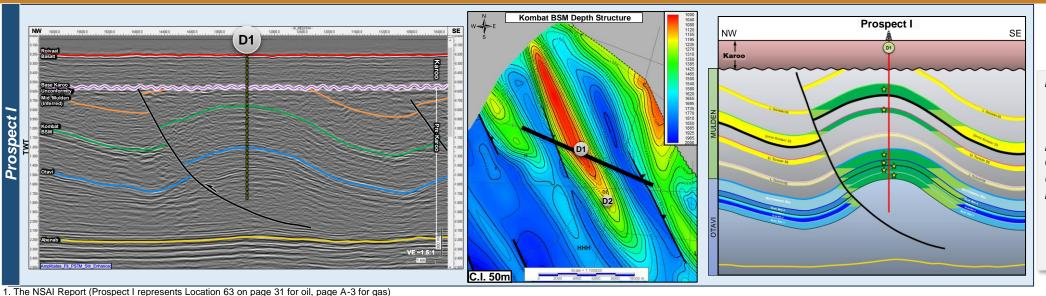
Drilling Depth: 3,800m MD Chance of Oil: Moderate-High² Unrisked Prospective Oil or Gas Resource Potential:

- 309 MM Bbls²
- 1.6 Tcf ²

2.The NSAI Report (Prospect O-P represents Location 68 on Page 31 for oil, page A-3 for gas)



Multi-Well Drilling Portfolio | Damara Fold Belt



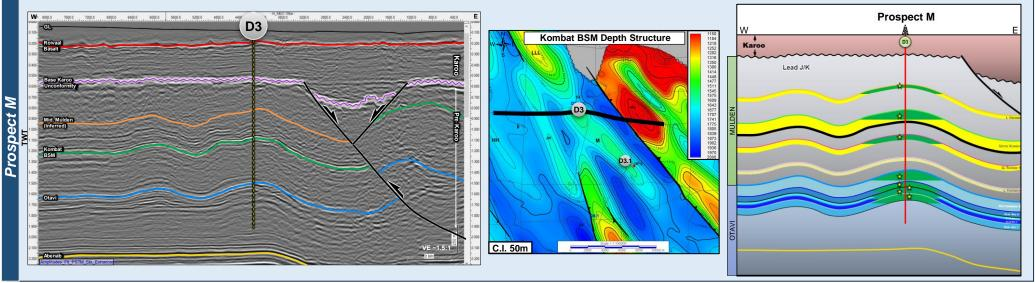
Prospect I Attributes:

- Large 4-way dip closures
- · Stacked reservoirs
- *Closure* = 6,000 acres

Drilling Depth: TBD Chance of Oil: Moderate¹ Unrisked Prospective Oil or Gas Resource Potential:

- 365 MM Bbls¹
- 1.9 Tcf 1





Prospect M Attributes:

- Large 4-way dip closures
- · Stacked reservoirs
- · Gas seep on structure
- Closure = 2100 acres

Drilling Depth: TBD

Chance of Oil: Moderate-High² Unrisked Prospective Oil or Gas Resource Potential:

- 223 MM Bbls²
- 1.2 Tcf²

2. The NSAI Report, (Prospect M represents Location 6 on page 31 for oil, page A-3 for gas)



Near Term Catalysts and Timeline for Drilling Activity

EXPLORATION PROGRAM SCHEDULE ¹											
	2024	2025									
	SEP	OCT	NOV	DEC	JAN	FEB	MAR	APR	MAY	JUN	JUL
Jarvie-1 Rig	Drill Naingopo Exploration Well (Damara Fold Belt)	Mob/ Demob	•			Tes	ting	Mob/ Demob	Арр	oraisal Drilli	ing²
Seismic Program Rift						30) Seismic A	cq.	Inter	pret	Drill G2

- > Operations team spud Naingopo well in July 2024¹, targeting Kambundu in November 2024¹
- > Received Environmental Clearance Certificate ("ECC") to drill up to 12 wells to July 2026
- > ReconAfrica owns a 1,000 HP conventional drilling rig (Jarvie-1)
- Rig ownership reduces drilling costs by up to 50% and provides control on schedule
- > Experienced drilling crew operate the well, working with world class third party service providers
- > Rated to drill up to ~13,000 vertical feet

The right rig for Damara Fold Belt and Rift Basin wells.

The rig is mobile, suitable for desert conditions and designed for drilling into conventional formations



^{2.} Appraisal drilling assumes success with one of the first two exploration wells



^{1.} Drilling schedule is subject to change

Prospect Naingopo (L) | Well Drilling Schematic - Currently Drilling

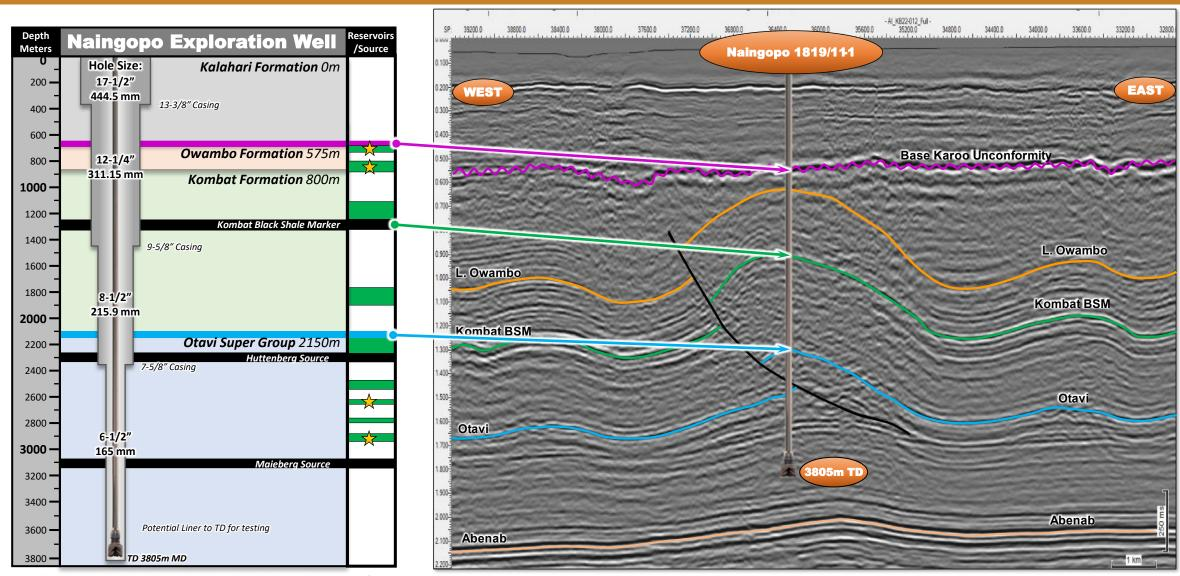


Illustration subject to change based on actual results, 90 day well

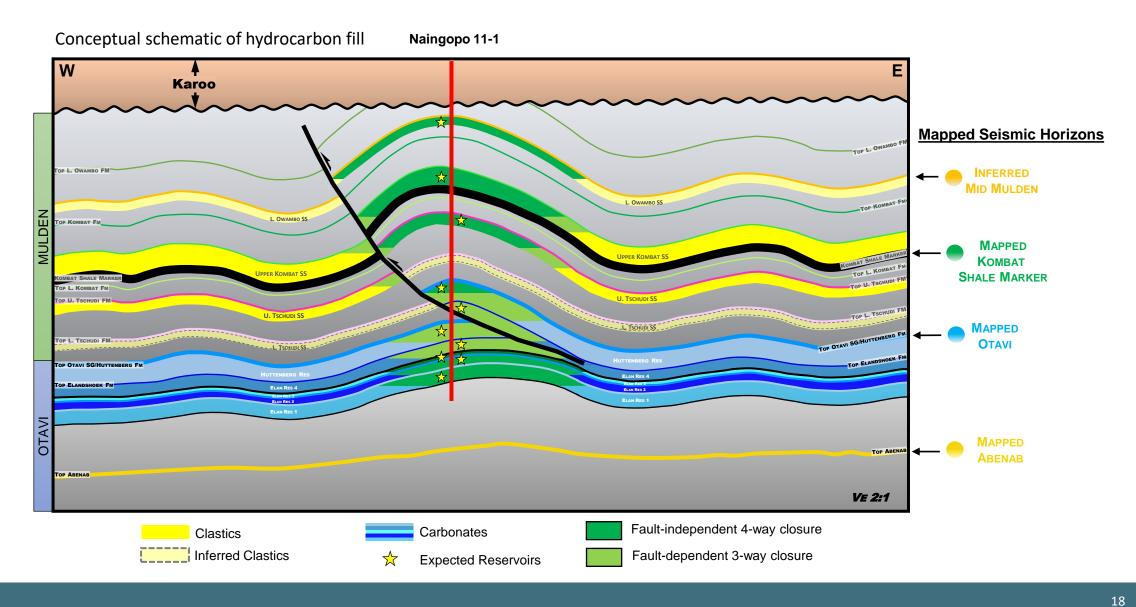


Reservoirs utilized for resource volumes by Netherland, Sewell and Assoc.

Time Section through Naingopo Well



Prospect Naingopo (L) | Reservoir Horizons





Monetization Options

Oil | Early Production System

Phase 1.a) Trucking to Walvis Bay

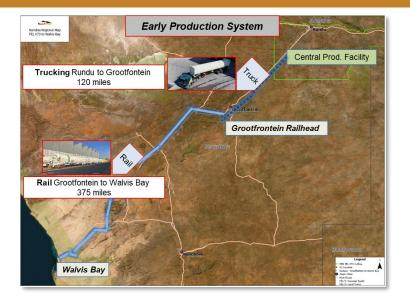
Early Production System
Short Cycle to Cash Flow

Phase 2 Longer term pipeline solution to be integrated into development

Proximity to High Quality Road, Rail and Port Infrastructure

Rail to Walvis Bay

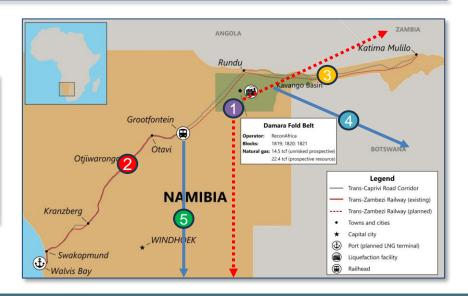
- > Road and rail system highly well developed
- > Maximize to the use of existing infrastructure
- > Medium term 8" pipeline to be built from central facility to Grootfrontein



Gas | Gas to Power

Phase 1.b)

	Infrastructure	PEL73 Options
1	Power	Gas to Power to SAPP (Southern Africa Power Pool)
2	Liquids Pipeline	LNG onsite rail to Walvis Bay for export and/or pipeline
3	Rail	Rail Trans-Zambezi to Zambia Industrial Mines
4	Rail/Road	Rail & Road to Botswana Mines via Trans-Kalahara Corridor
(5)	Rail/Roads	Rail & Road to Lüderitz Port & SA via the Trans-Oranje Corridor



Source: Internal company report provided by Oxford Economics Africa, September 2023



ESG | Generational Commitments

Create lasting ESG program for social and economic benefit for Namibians and Batswana







COMMUNITY

Generational Commitment

Drilled

36 solar powered

freshwater wells

C\$1.35 million donated for COVID relief efforts

10 post-secondary education scholarships & 7 nursing scholarship to Kavango & San students

EMPLOYMENT

Active Engagement with Local Communities

Strong local hiring and training policy

Comprehensive Stakeholder
Consultation, Environmental Impact
Assessments and Environmental
Management Plans for all projects
and activities

ECOSYSTEMS

Strict adherence to regulations, environmental and global best practices

No drilling in designated sensitive areas, local ecosystems will be protected

Working in concert with all relevant Government

Ministries

Namibia's Vision 2030, Harambee Prosperity Plan,
NDP5

CDP, UN Global Compact, TCFD, SASB, GRI Sustainability Disclosures



ReconAfrica 2.0 Investment Highlights

Experienced Management Team	➤ Seasoned exploration team with track record of finding Oil and Gas ➤ Experience in Rift Basin and Fold Belt exploration
Near Term Catalysts	➤ Naingopo Exploration Well Drilling
Attractive Risk Profile	➤ Proven petroleum systems with oil in stratigraphic wells and gas seeps ➤ Multi-play, multi-well exploration portfolio
Risk Mitigation	➤ Portfolio approach reduces single well failure and increases chance of success through multiple drilling opportunities
Damara Liquid Potential	➤ NSAI Damara Report highlights significant oil potential in the Damara Fold Belt
Pure Play Namibia Energy	➤ ReconAfrica represents pure play, public investment exposure to Namibia's energy sector





BRIAN REINSBOROUGH, CEO GRAYSON ANDERSEN, Investor Relations

Reconnaissance Energy Africa Ltd

Email: investors@reconafrica.com Ph: 1 877 631 1160 (Toll Free Canada & USA)

AFRICA

Namibia **Reconnaissance Energy Namibia Ltd.** PO Box 518 **Industrial Area 8, AMTA Building** Rundu, Namibia

Botswana Reconnaissance Energy Botswana Ltd. PO Box 45128 Riverwalk Gaborone, Botswana

NORTH AMERICA

Canada **Reconnaissance Energy Africa Ltd. Operations Office** 635 8 Avenue SW Calgary, Alberta Canada **T2P 0R3**

RECO: TSXV; RECAF: OTCQX; 0XD: Frankfurt





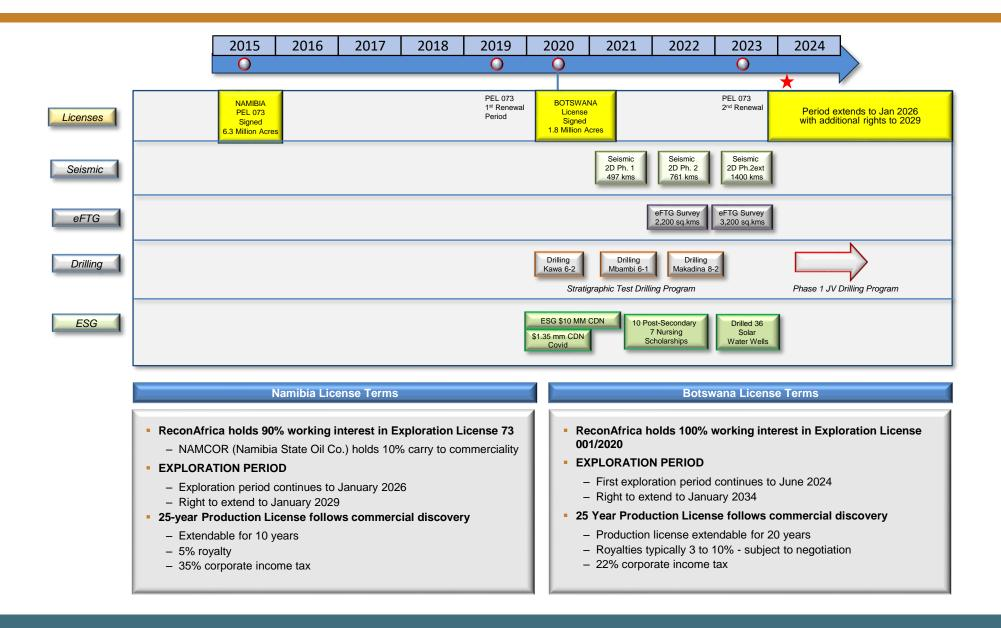






Appendix

ReconAfrica Timeline | Investments & Terms



The report of Netherland, Sewell & Associates, Inc. ("NSAI") entitled "Estimates of Prospective Resources to the Reconnaissance Energy Africa Ltd. Interests in Certain Prospects and Leads located in PEL 73, Kavango Basin, Namibia as of March 31, 2024" (the "NSAI Report") and the prospective resource estimates contained therein and in this presentation were prepared by NSAI, an independent qualified reserves evaluator, with an effective date of February 29, 2024. The NSAI Damara Report was prepared in accordance with the definitions and guidelines of the Canadian Oil and Gas Evaluation Handbook prepared jointly by the Society of Petroleum and Engineers (Calgary Chapter) (the "COGE Handbook") and the Canadian Institute of Mining, Metallurgy & Petroleum and National Instrument 51-101 – Standards of Disclosure for Oil and Gas Activities ("NI 51-101"). For additional information concerning the risks and the level of uncertainty associated with recovery of the prospective resources detailed herein and in the NSAI Report, the significant positive and negative factors relevant to the prospective resources estimates detailed herein and in the NSAI Report and a description of the project to which the prospective resources estimates detailed herein and in the NSAI Report and in the NSAI Report applies are contained within the NSAI Report, a copy of which has been filed with the Canadian Securities Administrators and is available under the Company's issued profile on SEDAR+ at www.sedarplus.ca.

The prospective resources shown in the NSAI Report have been estimated using probabilistic methods and are dependent on a petroleum discovery being made. If a discovery is made and development is undertaken, the probability that the recoverable volumes will equal or exceed the unrisked estimated amounts is 90 percent for the low estimate, 50 percent for the best estimate, and 10 percent for the high estimate. Low estimate and high estimate prospective resources have not been included in the NSAI Report. For the purposes of the NSAI Report, the volumes and parameters associated with the best estimate scenario of prospective resources are referred to as 2U. The 2U prospective resources have been aggregated beyond the prospect and lead level by arithmetic summation; therefore, these totals do not include the portfolio effect that might result from statistical aggregation. Statistical principles indicate that the arithmetic sums of multiple estimates may be misleading as to the volumes that may actually be recovered.

Oil volumes are expressed in millions of barrels (MMbbl); a barrel is equivalent to 42 United States gallons. Gas Volumes are expressed in billions of cubic feet (Bcf) at standard temperature and pressure bases.

There is no certainty that any portion of the resources will be discovered. If discovered, there is no certainty that it will be commercially viable to produce any portion of the resources.

The NSAI Report estimated the unrisked and risked gross (100 percent) prospective light/medium crude oil resources and the unrisked and risked company gross prospective light/medium oil resources to the Company's 90% interest in the leads and prospect located in petroleum exploration licence 73 that were subject to the NSAI Damara Report, as of March 31, 2024, to be:

Best Est	imate (2U) Prosp	pective Light/M	ledium Crude	Oil Resources (I	MMbbl)
	Unrisked				
Gross	Company		Gross	Company	
(100%)	Gross	Net ⁽²⁾	_(100%)	Gross	Net ⁽²⁾
3,423.6	3,081.2	2,927.2	225.6	203.0	192.9
153.1	137.8	130.9	5.5	5.0	4.7
484.5	436.1	414.3	25.2	22.7	21.6
1,602.5	1,442.3	1,370.2	37.8	34.0	32.3
3,908.1	3,517.3	3,341.4	250.8	225.7	214.4
1,755.6	1,580.1	1,501.1	43.4	39.0	37.1
	Gross (100%) 3,423.6 153.1 484.5 1,602.5 3,908.1	Unrisked Gross Company (100%) Gross 3,423.6 3,081.2 153.1 137.8 484.5 436.1 1,602.5 1,442.3 3,908.1 3,517.3	Unrisked Gross Company (100%) Gross Net ⁽²⁾ 3,423.6 3,081.2 2,927.2 153.1 137.8 130.9 484.5 436.1 414.3 1,602.5 1,442.3 1,370.2 3,908.1 3,517.3 3,341.4	Unrisked Gross (100%) Company Gross Net ⁽²⁾ Gross (100%) 3,423.6 153.1 137.8 130.9 5.5 3,081.2 2,927.2 130.9 5.5 225.6 25.6 25.6 25.0 484.5 130.9 130.9 130.9 130.0 130	Gross (100%) Company Gross Net(2) Gross (100%) Company Gross 3,423.6 153.1 3,081.2 137.8 2,927.2 25.6 203.0 5.5 5.0 203.0 5.5 5.0 484.5 436.1 414.3 25.2 1,602.5 1,442.3 1,370.2 37.8 34.0 3,908.1 3,517.3 3,341.4 250.8 225.7 225.7 25.8 225.7

Totals may not add because of rounding.

Note: Prospective resources are the arithmetic sum of multiple probability distributions.

- (1) These estimates are based on unrisked prospective resources that have been risked for chance of discovery and chance of development. If a discovery is made, there is no certainty that it will be developed or, if it is developed, there is no certainty as to the timing of such development.
- (2) Net prospective resources are after a 5-percent deduction for royalties.



The NSAI Report estimated the undiscovered original oil in place volumes and unrisked and risked gross (100%) prospective light/medium oil resources to the Company's 90% interest for each of the prospects and leads location for the Damara Fold and Thrust Belt play in petroleum exploration licence 73 that were subject to the NSAI Report, as of March 31, 2024, to be:

SUMMARY OF BEST ESTIMATE UNDISCOVERED ORIGINAL OIL-IN-PLACE AND PROSPECTIVE LIGHT/MEDIUM CRUDE OIL RESOURCES

DAMARA FOLD AND THRUST BELT PLAY AREA, PEL 73, KAVANGO BASIN, NAMIBIA

RECONNAISSANCE ENERGY AFRICA LTD.

AS OF MARCH 31, 2024

Subclass	Location	Alternate Name		ered OOIP (bbl) Company Gross ⁽²⁾	Light/Mediu	Prospective m Crude Oil es (MMbbl) Company Gross ⁽²⁾	P _g (Decimal)	Light/Mediu Resources	rospective m Crude Oil without P _d ⁽¹⁾ (bbl) Company Gross ⁽²⁾	Oil P _d ⁽³⁾ (Decimal)	Light/Mediu	rospective m Crude Oil es (MMbbl) Company Gross ⁽²⁾	Chance of Oil ⁽⁴⁾
Prospects													
Prospects	5	MM	440.3	396.3	88.1	79.3	0.10	8.8	7.9	0.66	5.8	5.2	Moderate
	6	M	1,113.6	1.002.3	222.7	200.5	0.10	24.7	22.3	0.69	17.2	15.4	Moderate-High
	7	ï.	905.7	815.1	181.1	163.0	0.11	22.6	20.4	0.66	15.0	13.5	Moderate-High
	26	ū	396.2	356.6	79.2	71.3	0.10	7.9	7.1	0.63	5.0	4.5	Moderate
	27	J-K	511.0	459.9	102.2	92.0	0.07	7.3	6.5	0.66	4.8	4.3	Moderate-High
	31	H South	1.962.7	1.766.4	392.5	353.3	0.08	32.6	29.3	0.69	22.6	20.3	Moderate-High
	32	В	683.2	614.9	136.6	123.0	0.13	17.1	15.4	0.66	11.3	10.2	Moderate-High
	63	ĭ	1,825.6	1.643.0	365.1	328.6	0.13	45.6	41.1	0.69	31.7	28.5	Moderate
	66	H North	2,386.6	2.147.9	477.3	429.6	0.10	47.7	43.0	0.69	33.1	29.8	Moderate-High
	67	Q South	330.3	297.3	66.1	59.5	0.07	4.7	4.2	0.59	2.8	2.5	Low-Moderate
	68	O-P	1,545.8	1,391.2	309.2	278.2	0.07	22.0	19.8	0.69	15.2	13.7	Moderate-High
	69	MMM	358.7	322.8	71.7	64.6	0.08	6.0	5.4	0.63	3.7	3.4	Moderate
	71	R/RR	237.7	213.9	47.5	42.8	0.11	5.3	4.7	0.50	2.6	2.4	Low-Moderate
	76	G	842.0	757.8	168.4	151.6	0.11	18.7	16.8	0.66	12.3	11.1	Moderate-High
	78	0	671.0	603.9	134.2	120.8	0.07	9.5	8.6	0.66	6.3	5.7	Moderate
	79	s	347.9	313.1	69.6	62.6	0.07	4.7	4.2	0.63	2.9	2.6	Low-Moderate
	81	Q	347.3	312.5	69.5	62.5	0.07	4.9	4.4	0.63	3.1	2.8	Low-Moderate
	89	F	1,463.8	1,317.4	292.8	263.5	0.10	29.3	26.3	0.69	20.3	18.3	Moderate-High
	102	Т	748.8	673.9	149.8	134.8	0.10	15.0	13.5	0.66	9.9	8.9	Low-Moderate
Total Pros	pects		17,118.1	15,406.2	3,423.6	3,081.2		334.3	300.9		225.6	203.0	
Leads													
	29	_	267.1	240.4	53.4	48.1	0.08	4.4	4.0	0.53	2.3	2.1	Moderate-High
	64	_	189.1	170.1	37.8	34.0	0.07	2.6	2.4	0.46	1.2	1.1	Moderate
	88	_	185.7	167.1	37.1	33.4	0.07	2.5	2.2	0.46	1.2	1.0	Moderate-High
	101	-	123.6	111.3	24.7	22.3	0.10	2.5	2.2	0.33	0.8	0.7	Low-Moderate
Total Lead	Is		765.4	688.9	153.1	137.8		12.0	10.8		5.5	5.0	

Totals may not add because of rounding.

Notes: In-place volumes are reported at surface conditions. Totals of in-place volumes and unrisked prospective resources beyond the prospect and lead levels are not reflective of volumes that can be expected to be recovered and are shown for convenience only.



⁽¹⁾ Risked prospective resources without Pd do not include risking for Chance of Development (Pd) and only include risking for Chance of Geologic Success (Pq).

⁽²⁾ Company Gross volumes are ReconAfrica's working interest share of the estimated gross (100%) volumes.

⁽³⁾ Oil P_d represents the chance of development assuming oil discovery.

⁽⁴⁾ Each prospect has the possibility to discover oil or gas. Chance of oil is based on techincal data available at the time of the evaluation and represents the likelihood that if a discovery is made, the fluid type would be oil. Page A-3 in the appendix summarizes these volumes assuming gas discovery.

The NSAI Report estimated the undiscovered original oil in place volumes and unrisked and risked gross (100%) prospective light/medium crude oil resources to the Company's 90% interest for each of the prospects and leads location for the Karoo Rift Play play in petroleum exploration licence 73 that were subject to the NSAI Report, as of March 31, 2024, to be:

SUMMARY OF BEST ESTIMATE UNDISCOVERED ORIGINAL OIL-IN-PLACE AND PROSPECTIVE LIGHT/MEDIUM CRUDE OIL RESOURCES KAROO RIFT PLAY AREA, PEL 73, KAVANGO BASIN, NAMIBIA RECONNAISSANCE ENERGY AFRICA LTD.

AS OF MARCH 31, 2024

			ered OOIP Light/Medium Crude Oil Resources without P _d Wbbl) Resources (MMbbl) (MMbbl)		$ \begin{array}{c cccc} & & & & & & & & & \\ Unrisked \ Prospective & & & & & & \\ Undiscovered \ OOIP & & & & & \\ Undiscovered \ OOIP & & & & \\ Undiscovered \ OOIP & & & & \\ Undiscovered \ OOIP & & & & \\ Unrisked \ Prospective & & \\ Unrisked \ Pro$				m Crude Oil without P _d ⁽¹⁾		Risked Pro Light/Mediur Resources	n Crude Oil
Subclass	Location	Gross (100%)	Company Gross ⁽²⁾	Gross (100%)	Company Gross ⁽²⁾	Effective P _g (Decimal)	Gross (100%)	Company Gross ⁽²⁾	P _d (Decimal)	Gross (100%)	Company Gross ⁽²⁾	
Prospects												
Trospecis	15	1,354.2	1,218.8	270.8	243.8	0.09	25.7	23.1	0.66	17.0	15.3	
	17 30	365.6 152.0	329.0 136.8	69.2 25.8	62.3 23.2	0.08	5.8 1.7	5.2 1.5	0.53 0.56	3.1 0.9	2.8 0.8	
	40	170.3	153.3	27.3	24.6	0.05	1.4	1.2	0.40	0.5	0.5	
	47 140	159.3	143.4	28.0	25.2	0.07	2.0	1.8	0.17	0.3	0.3	
		316.5	284.9	63.3	57.0	0.10	6.0	5.4	0.56	3.4	3.1	
Total Prospe	ects	2,518.0	2,266.2	484.5	436.1		42.5	38.3		25.2	22.7	
Leads	1	191.5	172.3	38.3	34.5	0.06	2.2	2.0	0.30	0.7	0.6	
	2	242.3	218.0	41.6	37.5	0.05	1.9	1.7	0.36	0.7	0.6	
	3	205.1	184.6	30.8	27.7	0.04	1.1	1.0	0.33	0.4	0.3	
	9	51.6 161.7	46.4 145.6	10.3 25.6	9.3 23.0	0.08 0.04	0.6	0.5 1.0	0.46 0.30	0.3	0.2 0.3	
	10	158.8	142.9	27.9	25.1	0.05	1.4	1.2	0.40	0.5	0.5	
	11 13	130.2 99.7	117.2 89.8	22.2 19.9	19.9 18.0	0.05	1.1 1.2	1.0 1.0	0.53 0.43	0.6 0.5	0.5 0.4	
	14	196.1	176.5	35.4	31.8	0.05	1.8	1.6	0.20	0.4	0.4	
	18	190.7	171.7	31.3	28.2	0.04	1.4	1.2	0.23	0.3	0.3	
	19 20	213.0 158.3	191.7 142.5	42.6 31.7	38.3 28.5	0.08	2.5 1.8	2.2 1.6	0.36 0.17	0.9	0.8	
	21	370.6	333.5	74.1	66.7	0.06	4.3	3.8	0.59	2.5	2.3	
	22A 22B	869.4 563.1	782.4 506.8	173.9 112.6	156.5 101.4	0.08	10.0 6.5	9.0 5.8	0.66 0.63	6.6 4.1	5.9 3.6	
	228	232.3	209.0	34.8	31.4	0.06	1.3	1.2	0.03	0.4	0.4	
	24A	222.5	200.3	40.7	36.6	0.05	2.1	1.9	0.33	0.7	0.6	
	24B 33	170.4 28.8	153.4 25.9	30.2 5.8	27.2 5.2	0.05	1.5 0.3	1.4 0.3	0.26 0.23	0.4 0.1	0.4 0.1	
	34	222.3	200.0	40.6	36.6	0.05	2.1	1.9	0.30	0.6	0.6	
	35	86.4	77.8	17.3	15.6	0.08	1.0	0.9	0.40	0.4	0.4	
	36 50	166.5 148.4	149.9 133.5	26.5 22.9	23.9 20.6	0.04 0.04	1.1 0.9	1.0 0.9	0.53 0.46	0.6 0.4	0.5 0.4	
	51	51.9	46.7	10.4	9.3	0.06	0.6	0.5	0.46	0.3	0.2	
	52 56	222.0	199.8	40.6	36.5	0.05	2.1	1.9	0.36	0.8	0.7	
	57	113.4 109.6	102.1 98.7	18.8 18.0	17.0 16.2	0.05 0.05	0.9	0.8 0.7	0.43 0.36	0.4 0.3	0.3	
	58	115.9	104.3	23.2	20.9	0.06	1.3	1.2	0.33	0.4	0.4	
	60 61	116.4 209.1	104.8 188.2	23.3 41.8	21.0 37.6	0.08	1.3 2.4	1.2 2.2	0.33	0.4	0.4	
	103	207.8	187.0	33.5	30.1	0.04	1.4	1.3	0.36	0.5	0.5	
	106	147.9	133.1	22.9	20.6	0.04	0.9	0.8	0.56	0.5	0.5	
	113 118	131.8 74.1	118.6 66.7	22.4 14.8	20.2 13.3	0.05	1.1 0.8	1.0 0.8	0.53 0.50	0.6 0.4	0.5 0.4	
	119	128.4	115.5	21.9	19.7	0.05	1.0	0.9	0.53	0.6	0.5	
	120	73.6	66.2	14.7 22.8	13.2	0.08	0.8	0.8	0.50	0.4	0.4	
	125 137	113.9 205.8	102.5 185.2	30.9	20.5 27.8	0.06	1.3 1.1	1.2 1.0	0.43 0.23	0.6 0.3	0.5 0.2	
	138	192.6	173.4	31.8	28.6	0.04	1.4	1.3	0.23	0.3	0.3	
	142 146	205.5 705.6	185.0 635.0	30.8 141.1	27.7 127.0	0.04	1.1 8.1	1.0 7.3	0.43 0.66	0.5 5.4	0.4 4.8	
	149	205.3	184.7	30.8	27.7	0.06	1.1	1.0	0.23	0.3	0.2	
	150	147.1	132.4	22.7	20.4	0.04	0.9	0.8	0.46	0.4	0.4	
	151 152	147.2 147.1	132.5 132.4	22.7 25.6	20.4 23.0	0.04 0.05	0.9	0.8	0.53 0.46	0.5 0.6	0.4 0.5	
Total Leads		8,851.7	7,966.5	1,602.5	1,442.3		82.0	73.8		37.8	34.0	

Totals may not add because of rounding

Notes: In-place volumes are reported at surface conditions. Totals of in-place volumes and unrisked prospective resources beyond the prospect and lead levels are not reflective of volumes that can be expected to be recovered and are shown for convienence only.



⁽¹⁾ Risked prospective resources without P_d do not include risking for Chance of Development (P_d) and only include risking for Chance of Geologic Success (P_g).

⁽²⁾ Company Gross volumes are ReconAfrica's working interest share of the estimated gross (100%) volumes.

The NSAI Report estimated the unrisked and risked gross (100%) prospective natural gas resources and the unrisked and risked company gross prospective natural gas resources to the Company's 90% interest in the leads and prospect located in petroleum exploration licence 73 that were subject to the NSAI Damara Report, as of March 31, 2024, to be:

		Best Estimate (2U) Prospective Gas Resources (Bcf)									
		Unrisked		Risked ⁽¹⁾							
Subclass	Gross (100%)	Company Gross	Net ⁽²⁾	Gross (100%)	Company Gross	Net ⁽²⁾					
Prospects	17,972.2	16,175.0	15,366.2	972.3	875.1	831.3					
Leads	812.7	731.4	694.8	19.5	17.6	16.7					

Note: Prospective resources are the arithmetic sum of multiple probability distributions.



⁽¹⁾ These estimates are based on unrisked prospective resources that have been risked for chance of discovery and chance of development. If a discovery is made, there is no certainty that it will be developed or, if it is developed, there is no certainty as to the timing of such development.

⁽²⁾ Net prospective resources are after a 5-percent deduction for royalties.

The NSAI Report estimated the undiscovered original gas in place volumes and unrisked and risked gross (100%) prospective natural gas resources to the Company's 90% interest for each of the prospects and leads location for the Damara Fold and Thrust Belt play in petroleum exploration licence 73 that were subject to the NSAI Report, as of March 31, 2024, to be:

SUMMARY OF BEST ESTIMATE UNDISCOVERED ORIGINAL GAS-IN-PLACE AND PROSPECTIVE GAS RESOURCES DAMARA FOLD AND THRUST BELT PLAY AREA, PEL 73, KAVANGO BASIN, NAMIBIA RECONNAISSANCE ENERGY AFRICA LTD. AS OF MARCH 31, 2024

								Risked Pros	spective Gas				
			Undiscove	ered OGIP	Unrisked F	Prospective		Resources	without P _d ⁽¹⁾		Risked Pros	pective Gas	
			(B	cf)	Gas Reso	urces (Bcf)		(B	cf)		Resource	ces (Bcf)	
		Alternate	Gross	Company	Gross	Company	Pq	Gross	Company	Gas P _d ⁽³⁾	Gross	Company	_
Subclass	Location	_Name_	(100%)	Gross ⁽²⁾	(100%)	Gross ⁽²⁾	(Decimal)	(100%)	Gross ⁽²⁾	(Decimal)	(100%)	Gross ⁽²⁾	Chance of Gas ⁽⁴⁾
Prospects													
	5	MM	721.3	649.2	468.9	422.0	0.10	46.9	42.2	0.52	24.6	22.1	Moderate
	6	M	1,776.0	1,598.4	1,154.4	1,039.0	0.11	128.1	115.3	0.55	70.8	63.7	Low-Moderate
	7	L	1,441.6	1,297.4	937.0	843.3	0.13	117.1	105.4	0.55	64.7	58.2	Low-Moderate
	26	LL	647.4	582.7	420.8	378.7	0.10	42.1	37.9	0.50	20.9	18.8	Moderate
	27	J-K	819.6	737.7	532.8	479.5	0.07	37.8	34.0	0.52	19.8	17.9	Low-Moderate
	31	H South	3,105.4	2,794.8	2,018.5	1,816.7	0.08	167.5	150.8	0.58	97.2	87.4	Low-Moderate
	32	В	1,106.2	995.5	719.0	647.1	0.13	89.9	80.9	0.55	49.6	44.7	Low-Moderate
	63	1	2,966.5	2,669.8	1,928.2	1,735.4	0.13	241.0	216.9	0.58	139.8	125.8	Moderate
	66	H North	3,825.1	3,442.6	2,486.3	2,237.7	0.10	248.6	223.8	0.58	144.2	129.8	Low-Moderate
	67	Q South	543.3	489.0	353.1	317.8	0.07	25.1	22.6	0.44	11.1	10.0	Moderate-High
	68	O-P	2,497.8	2,248.1	1,623.6	1,461.2	0.07	115.3	103.7	0.55	63.7	57.3	Low-Moderate
	69	MMM	586.7	528.0	381.3	343.2	0.08	31.7	28.5	0.47	14.9	13.4	Moderate
	71	R/RR	401.3	361.1	260.8	234.7	0.11	29.0	26.1	0.39	11.2	10.1	Moderate-High
	76	G	1,359.2	1,223.3	883.5	795.1	0.11	98.1	88.3	0.55	54.2	48.7	Low-Moderate
	78	0	1,102.0	991.8	716.3	644.7	0.07	50.9	45.8	0.55	28.1	25.3	Moderate
	79	S	571.6	514.5	371.6	334.4	0.07	24.9	22.4	0.47	11.7	10.5	Moderate-High
	81	Q	574.3	516.9	373.3	336.0	0.07	26.5	23.9	0.47	12.4	11.2	Moderate-High
	89	F	2,344.9	2,110.4	1,524.2	1,371.8	0.10	152.4	137.2	0.58	88.4	79.5	Low-Moderate
	102	Т	1,259.3	1,133.4	818.6	736.7	0.10	81.9	73.7	0.55	45.2	40.7_	Moderate-High
Total Pro	spects		27,649.5	24,884.6	17,972.2	16,175.0		1,754.7	1,579.2		972.3	875.1	
Leads													
	29	_	431.7	388.5	280.6	252.5	0.08	23.3	21.0	0.39	9.0	8.1	Low-Moderate
	64	-	310.4	279.3	201.7	181.6	0.07	14.1	12.7	0.30	4.3	3.9	Moderate
	88	_	299.9	269.9	195.0	175.5	0.07	13.1	11.8	0.28	3.6	3.2	Low-Moderate
	101	-	208.3	187.5	135.4	121.8	0.10	13.5	12.2	0.19	2.6	2.4	Moderate-High
Total Lea	ds		1,250.3	1,125.3	812.7	731.4		64.0	57.6		19.5	17.6	

Totals may not add because of rounding.

Notes: In-place volumes are reported at surface conditions. Totals of in-place volumes and unrisked prospective resources beyond the prospect and lead levels are not reflective of volumes that can be expected to be recovered and are shown for convenience only.



⁽¹⁾ Risked prospective resources without P_d do not include risking for Chance of Development (P_d) and only include risking for Chance of Geologic Success (P_q).

⁽²⁾ Company Gross volumes are ReconAfrica's working interest share of the estimated gross (100%) volumes.

⁽³⁾ Gas P_d represents the chance of development assuming gas discovery.

⁽⁴⁾ Each prospect has the possibility to discover oil or gas. Chance of gas is based on techincal data available at the time of the evaluation and represents the likelihood that if a discovery is made, the fluid type would be gas.